

The Map Company that specialises in Laminated Wall Maps,

Posters and Charts of all kinds for the World of Education!

### **Product Catalogue**



**MAPCO NZ Ltd** is a major supplier of Educational Resources specializing in teaching Wall Maps, Charts & Posters to Educational Institutes, throughout NZ, from Pre Schools, Day care, Kohanga Reo, Early Learning to Primary, Intermediate, High Schools, Colleges, Kura & Te Wananga. We also have a great selection of other Educational Tools-including Globes, Maori History Books and much more.

As well as education we have many people who choose to purchase Maps etc for Home, Office or Business use.. Travellers of the World and Home Schooling and many any other things.

Whether you purchase 1 or 20 items, we appreciate your business and look forward to upgrading your requirements in the years to come.

Most of our Maps, Charts and Posters come with a special non-glare finish, high quality lamination film which makes them easy to read from any location. Long lasting and durable.

Our Range is changing constantly.

#### FOR OUR COMPLETE RANGE OF PRODUCTS VISIT WEBSITE

www.mapco.co.nz





#### **New Zealand Maps**



NZ001 - NZ Regions 610mm x 920mm



NZ0010 - NZ Hema 700mm x 1000mm



NZ005 - NZ Topographical 720mm x 880mm



NZ011 - NZ Kiwi 620mm x 880mm



NZ150 - NZ Geographx 690mm x 960mm



NZ003 - North Island Reversible 700mm x 1000mm



NZ006 - North Island **Topographical** 720mm x 870mm



NZ110 - North Island Kiwi 620mm x 880mm





NZ022 - NZ Executive 600mm x 770mm



NZ004 - South Island Reversible 700mm x 1000mm



NZ007 - South Island **Topographical** 720mm x 870mm



NZ111 - South Island Kiwi 620mm x 880mm



NZ025 Dubious, Dodgy & Dangerous Destinations 500mm x 700mm

## Map NZ LTD

#### **Kiwi Ultimate Maps**

NZ0012 - North Island Ultimate 1600mm x 1100mm From \$260.00



NZ0013 - South Island Ultimate 1600mm x 1100mm From \$260.00

### **Geographx Topo Maps**



NZ151 - The Large North Island 1300mm x 960mm \$120.00 PAPER SPECIAL- \$100.00 Laminated 2nds



NZ152- The Large South Island 1300mm x 960mm \$120.00 PAPER SPECIAL - \$100.00 Laminated 2nds



#### **Geological & Niwa Maps**

\* All maps are approximately 690mm x 990mm




NZ161 - NZ Geological 590mm x 910mm




NZ162 - North Island Geological 840mm x 1040mm



NZ163 - South Island Geological 840mm x 1040mm




NZ030 - Bathymetric Map of NZ 680mm x 1000mm



NZ050 - Undersea NZ 700mm x 1000mm




NZ028 - NZ Diverse Sea Floor Sediments 700mm x 1000mm



NZ054 - Tectonic Map of NZ 680mm x 1000mm



NZ026 - NZ Bathymetry 750mm x 1080mm



NZ049 - Undersea Volcanoes 700mm x 1000mm



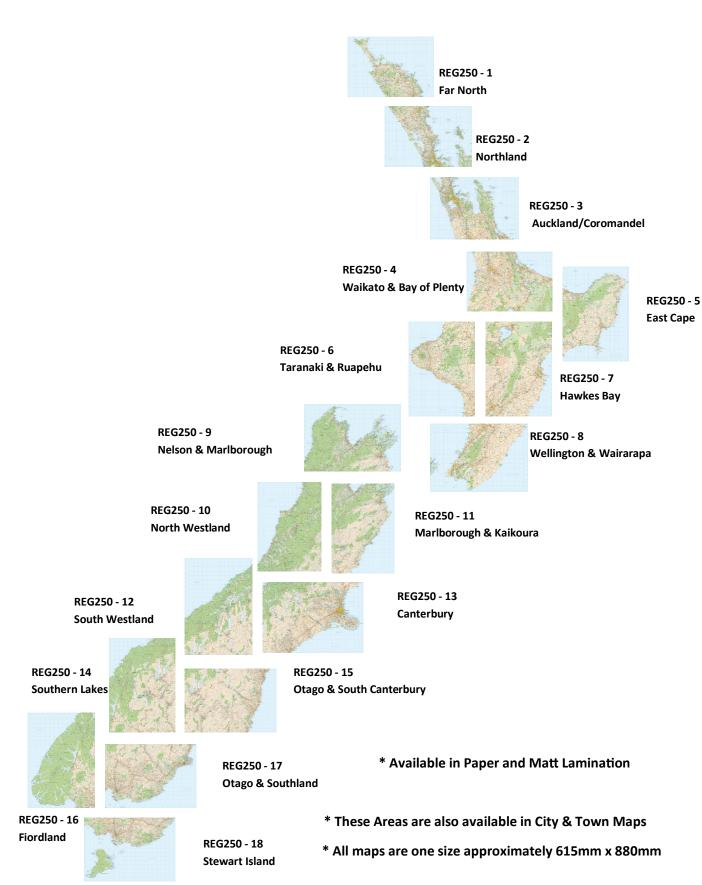
SPC001 - Pacific ocean Floor 830mm x 555mm



NZ155 - Marlborough Sounds 690mm x 990mm



### **NZ Rural Maps**





#### **NZ Track Maps**







NZTK0003 -**Tongariro Circuit** Front - Tongariro Track **Reverse - Tongariro National Park 3D** 







LAKE WAIKAREMOANA TRACK

NZTK0002-Lake Waikaremoana Front - Lake Waikaremoana Track Reverse - Te Urewera/Whirinaki 3D

Laminated or PAPER FLAT Available 840mm x 594mm











NZTK0004 -Whanganui Journey Front - Taumaranui to Whakahoro Reverse - Whakahoro to Pipiriki

**Laminated or PAPER FLAT Available** 840mm x 594mm



NZTK0005-Kaimai Mamaku

**Laminated or PAPER FOLDED Available** 1000mm x 700mm

\* All maps are one size approximately 840mm x 600mm and double sided

# Map Conzider

## HEAPHY TRACK LANGUAGE LEGION HAP AND TRACK COOL TO THE COOL THAT THAT THE COOL THAT TH

NZTK0006 - Heaphy Track Front - Heaphy Track

Reverse - Kahurangi National Park

840mm x 594mm



NZTK0009 - Kepler Track Front - Kepler Track

Reverse - Fiordland National Park

840mm x 594mm

#### **NZ Track Maps**



NZTK0007 - Routeburn Track Front - Routeburn Track Greenstones/Caples

Reverse - Mount Aspiring National Park



NZTK0008 - Milford Track

Front - Milford Track

Reverse - The Road to Milford Sound


840mm x 594mm



NZTK0010 - Abel Tasman Front - Abel Tasman Coast Track, Inland Track

Reverse - Tasman Bay & Golden Bay

840mm x 594mm



NZTK0011 - Rakiura Track Front - Rakiura Track North West Circuit

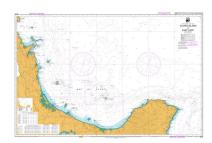
Reverse - Rakiura National Park

840mm x 594mm

\*These are available Folded on a waterproof, tear-resistant stone paper

#### Marine & Harbour Charts (All Areas available)

All Sizes Approx. 1100mm x 720mm



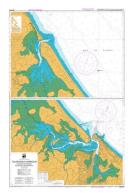
NZ54 - Cuvier Island to East Cape



NZ532 - Approaches to Auckland



NZ5125 - Bay Of Islands



NZ5411 - Tauranga Harbour



NZ533 - Firth of Thames



NZ25 - South Island



NZ63 - Kaikoura Peninsula



#### Maori Maps & Pukapuka

(Exclusive Mapco NZ Ltd Maps)



MA001 - Aotearoa Tribal Iwi Map 840mm x 590mm



MA004 - Treaty of Waitangi Chart 590mm x 840mm



MA008 - Matariki 620mm x 870mm



MA002 - Te Ika a Maui - Double Sided



720mm x 870mm



MA006 - Maori Oral **History Atlas** 210mm x 300mm



MA007 - Maori **Place Names** 150mm x 210mm





MA003 - Te Wai Pounamu - Double Sided 720mm x 870mm



MA005 - Nga Motu o Te Iwi Maori 1840 Approx. 600mm x 920mm



#### Pacific & Australia Maps



NZ016 - Samoa - Double Sided 1000mm x 700mm



NZ009 - Asia West Pacific 1000mm x 870mm



NZ019 - Papua New Guinea 1000mm x 700mm





NZ047 - Tonga & Fiji 1000mm x 690mm





NZ048 - Cook Islands & Tahiti 1000mm x 690mm



CTR033 Australia Road & Terrain 980mm x 880mm



CTR032 - Australia Large 1000mm x 875mm CTR034 - Australia Handy 250mm x 120mm



CTR001 - Australia 900mm x 600mm



#### **World Maps - Large**



Mapco has a few different Mural maps available, these are like wall paper and are glued to a wall or board.

Enquire for more information as to what is available and prices.



**WLD014 - World XL Blue** 1825mm x 1220mm



WLD015 - World XL Antique 1825mm x 1220mm



#### **World Maps**



WLD033 - World Mega Map 2320mm x 1460mm



WLD003 - World Large NZ Centred 1550mm x 990mm



WLD021 - World Large with Flags 1430mm x 990mm



WLD055 - World Political Standard 1000mm x 650mm



WLD016 - Upside Down World 850mm x 600mm



WLD007 - World with Flags Small 1000mm x 700mm

## Map NZ LTD

#### (Exclusive to MAPCO NZ LTD)



WLD002 - Mapco World Political 840mm x 600mm



WLD056 - Mapco World No Names Approx 760mm x 520mm



WLD013 - Earth at Night 900mm 560mm



WLD005 - World Peters **Projection** 820mm x 590mm



WLD006 - World Kiwi 1000mm x 700mm



SPC004 - Dynamic Earth 920mm x 610mm



WLD010 - Fractured Earth Approx. 840mm x 520mm



WLD004 - World Antique 1170mm x 780mm



WLD050 - World Explorer 810mm x 510mm



WLD027 - New & ACCVRAT World 920mm x 620mm



WLD030 - Mapco World A3 (Min Order 10 @ \$10.00 each



WLD018 - Children's Illustrated World 1370mm x 1000mm

**OUT OF STOCK** 



WLD017 - Animals Illustrated World 1370mm x 1000mm

**OUT OF STOCK** 



#### **Countries of the World**



**CTR003 - China** 760mm x 600mm



CTR006 - Spain & Portugal 830mm x 560mm GLOSS ONLY



CTR011 - The Balkans 760mm x 600mm



**CTR022 - Greece** 760mm x 600mm



CTR009A - USA Classic 1100mm x 770mm



CTR009B - USA Executive 1100mm x 770mm



CTR017 - Central America 770mm x 600mm



CTR013 - The Middle East 760mm x 600mm



CTR015A - Europe Classic 760mm x 600 mm



CTR015B - Europe Executive 760mm x 600mm



**CTR018 - Russia** 770mm x 600mm



**CTR023 - Canada** 970mm x 810mm



CTR004 - France & The Netherlands 600mm x 770mm



**CTR005 - Italy** 600mm x 860mm



**CTR007 - Germany** 600mm x 770mm



CTR008 - South America 600mm x 770mm



CTR010 - Afghanistan & Pakistan 600mm x 770mm



#### **Countries of the World**



CTR012 - Britain & Ireland 600mm x 760mm



CTR016 - The Americas 900mm x 600mm



CTR019 - India 600mm x 770mm



CTR020 - Africa 600mm x 770mm



CTR021 - Japan 640mm x 730mm

#### **Other Maps**



CTR014 - Shakespeare's Britain 700mm x 500mm



CTR030- Mapco Europe **Physical (Exclusive to MAPCO NZ)** 800mm x 570mm



CTR029 - Mapco Europe Political (Exclusive to MAPCO NZ) 800mm x 570mm



SPC102 - Europe 920mm x 620mm



SPC003 - Antarctica 790mm x 510mm



#### **Charts & Posters**



SPC062 - Educational Basics 610mm x 920mm



**SPC057 - Times Tables** 610mm x 920mm



SPC012 - Periodic Tables 920mm x 610mm



SPC007 - Human Body 610mm x 920mm



SPC084 - Body Posterior Attachments 610mm x 920mm



SPC011 - NZ Fish ID Approx. 590mm x 770mm



SPC056 - Tell The Time 610mm x 920mm



SPC058 - The Ocean 590mm x 840mm



SPC059- Arctic & Antarctic 610mm x 920mm



SPC072 - Volcanoes 590mm x 840mm



SPC060- Dinosaurs 610mm x 920mm

\*Limited stock available on some of these products



#### **Charts & Posters**



SPC008 - Solar System (B) 920mm x 610mm



SPC010 - Solar System (P) 920mm x 610mm



SPC018 - Solar System with Moons SPC100 - Solar (19) 920mm x 610mm



920mm x 610mm

#### **Music Charts**



SPC014 - Guitar Chords 610mm x 920mm



SPC061 - Guitar Black 610mm x 920mm



SPC074 - Guitar Purple 530mm x 820mm



SPC017 - Guitar Riffs 590mm x 840mm



SPC016 - Classic Guitar 610mm x 920mm



\*SPC019 - Piano Chords 760mm x 520mm



\*SPC015 - Ukulele 420mm x 570mm

\*These posters are exclusive to MAPCO NZ LTD

## Mar NZ LTD

#### **Globes**



GLB061 - Apollo 23cm Globe Plastic Base



GLB034 - Traveller 30cm Globe Plastic Base **OUT OF STOCK** 



GLB014 - Trekker 15cm Plastic Base Min Order 6



GLB027 - Explorer 30cm Globe Metal Base



GLB058 - Pioneer 30cm Metal Base Full Meridian



GLB033 - Quincy 23cm Wooden Base **OUT OF STOCK** 



GLB032 - Forester 23cm Wooden Base **OUT OF STOCK** 



GLB031 - Franklin 30cm Metal Base



**GLB011 - Animals Inflatable** 50cm Plastic **OUT OF STOCK** 



**GLB010 - Animals Inflatable** 30cm Plastic **OUT OF STOCK** 



GLB050 - Inflatable Political 40cm Plastic



GLB052 - Inflatable Political 30cm Plastic

\* More Globes available on request \*Limited stock available on some of these Globes please enquire