

The Map Company that specialises in Laminated Wall Maps,

Posters and Charts of all kinds for the World of Education!

Product Catalogue



MAPCO NZ Ltd is a major supplier of Educational Resources specializing in teaching Wall Maps, Charts & Posters to Educational Institutes, throughout NZ, from Pre Schools, Day care, Kohanga Reo, Early Learning to Primary, Intermediate, High Schools, Colleges, Kura & Te Wananga. We also have a great selection of other Educational Tools-including Globes, Maori History Books and much more.

As well as education we have many people who choose to purchase Maps etc for Home, Office or Business use.. Travellers of the World and Home Schooling and many any other things.

Whether you purchase 1 or 20 items, we appreciate your business and look forward to upgrading your requirements in the years to come.

Most of our Maps, Charts and Posters come with a special non-glare finish, high quality lamination film which makes them easy to read from any location. Long lasting and durable.

Our Range is changing constantly.

FOR OUR COMPLETE RANGE OF PRODUCTS VISIT WEBSITE

www.mapco.co.nz





New Zealand Maps



NZ001 - NZ Regions 610mm x 920mm



NZ0010 - NZ Hema 700mm x 1000mm



NZ005 - NZ Topographical NZ011 - NZ Kiwi 720mm x 880mm



620mm x 880mm



NZ150 - NZ Geographx 690mm x 960mm



NZ003 - North Island Reversible 700mm x 1000mm



NZ006 - North Island **Topographical** 720mm x 870mm



NZ110 - North Island Kiwi 620mm x 880mm



NZ022 - NZ Executive 600mm x 770mm



NZ004 - South Island Reversible 700mm x 1000mm



NZ007 - South Island **Topographical** 720mm x 870mm



NZ111 - South Island Kiwi 620mm x 880mm

Map NZ LTD

Kiwi Ultimate Maps

NZ0012 - North Island Ultimate 1600mm x 1100mm



NZ0013 - South Island Ultimate 1600mm x 1100mm

Geographx Topo Maps



NZ151 - The Large North Island 1300mm x 960mm



NZ152- The Large South Island 1300mm x 960mm



Geological & Niwa Maps

* All maps are approximately 690mm x 990mm




NZ161 - NZ Geological 590mm x 910mm




NZ162 - North Island Geological 840mm x 1040mm



NZ163 - South Island Geological 840mm x 1040mm



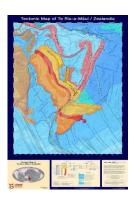
NZ030 - Bathymetric Map of NZ 680mm x 1000mm



NZ050 - Undersea NZ 700mm x 1000mm




NZ028 - NZ Diverse **Sea Floor Sediments** 700mm x 1000mm



NZ054 - Tectonic Map of NZ 680mm x 1000mm



NZ026 - NZ Bathymetry 750mm x 1080



NZ049 - Undersea Volanoes 700mm x 1000mm



SPC001 - Pacific ocean Floor 830mm x 555mm



NZ155 - Marlborough Sounds 690mm x 990mm



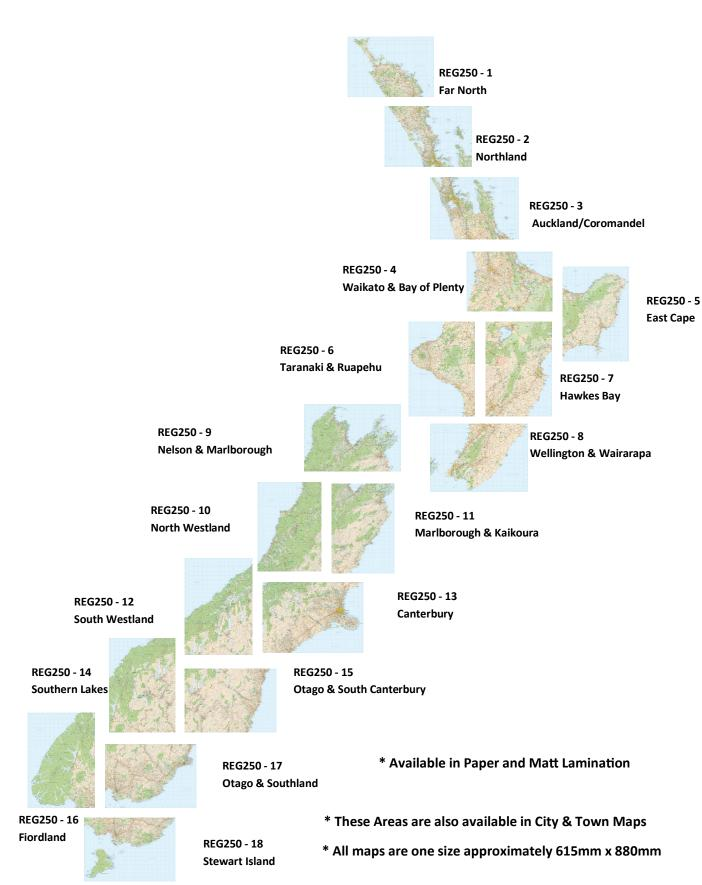
NZ024 - Lake Taupo 880mm x 840mm



NZ154 - Coromandel Peninsula 1350mm x 900mm



NZ Rural Maps





NZ Track Maps





TONGARIRO CIRCUIT MORE NEL COLOR COL

NZTK0003 -Tongariro Circuit Front - Tongariro Track Reverse - Tongariro National Park 3D

Laminated or PAPER FLAT Available 840mm x 594mm





LAKE WAIKAREMOANA TRACK

NZTK0002-Lake Waikaremoana Front - Lake Waikaremoana Track Reverse - Te Urewera/Whirinaki 3D

Folded/Laminated Available 840mm x 594mm



WHANGANUI JOURNEY





NZTK0004 -Whanganui Journey Front - Taumaranui to Whakahoro Reverse - Whakahoro to Pipiriki Laminated or PAPER FLAT Available

Laminated or PAPER FLAT Available 840mm x 594mm Tararua Range

Laminated 730mm x 690mm

* All maps are one size approximately 840mm x 600mm and double sided

Map Conzider

HEAPHY TRACK LANGUAGE LEGION HAP AND TRACK COOL TO THE COOL THAT THAT THE COOL THAT TH

NZTK0006 - Heaphy Track Front - Heaphy Track

Reverse - Kahurangi National Park

840mm x 594mm




NZTK0009 - Kepler Track Front - Kepler Track

Reverse - Fiordland National Park

840mm x 594mm

NZ Track Maps



NZTK0007 - Routeburn Track Front - Routeburn Track Greenstones/Caples

Reverse - Mount Aspiring National Park



NZTK0008 - Milford Track

Front - Milford Track

Reverse - The Road to Milford Sound


840mm x 594mm



NZTK0010 - Abel Tasman Front - Abel Tasman Coast Track, Inland Track

Reverse - Tasman Bay & Golden Bay

840mm x 594mm



NZTK0011 - Rakiura Track Front - Rakiura Track North West Circuit

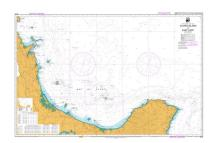
Reverse - Rakiura National Park

840mm x 594mm

*These are available Folded on a waterproof, tear-resistant stone paper

Marine & Harbour Charts (All Areas available)

All Sizes Approx. 1100mm x 720mm



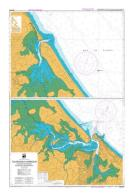
NZ54 - Cuvier Island to East Cape



NZ532 - Approaches to Auckland



NZ5125 - Bay Of Islands



NZ5411 - Tauranga Harbour



NZ533 - Firth of Thames



NZ25 - South Island



NZ63 - Kaikoura Peninsula



Maori Maps & Pukapuka

(Exclusive Mapco NZ Ltd Maps)



MA001 - Aotearoa **Tribal Iwi Map** 840mm x 590mm



MA004 - Treaty of Waitangi Chart 590mm x 840mm



MA008 - Matariki 620mm x 870mm



MA005 - Nga Motu o Te Iwi Maori 1840 Approx. 600mm x 920mm



MA002 - Te Ika a Maui - Double Sided 720mm x 870mm



MA006 - Maori Oral **History Atlas** 210mm x 300mm



MA007 - Maori **Place Names** 150mm x 210mm



MA015 - Te Reo Maori **NZ Satellite** 594mm x 841mm



MA003 - Te Wai Pounamu - Double Sided 720mm x 870mm



MA013 - Te Reo Maori NZ 595mm x 842mm



MA014 - Te Reo Maori World 841mm x 594



Pacific & Australia Maps



NZ016 - Samoa - Double Sided 1000mm x 700mm



NZ009 - Asia West Pacific 1000mm x 870mm



NZ019 - Papua New Guinea 1000mm x 700mm





NZ047 - Tonga & Fiji 1000mm x 690mm





NZ048 - Cook Islands & Tahiti 1000mm x 690mm



CTR033 Australia Road & Terrain 980mm x 880mm



CTR032 - Australia Large 1000mm x 875mm CTR034 - Australia Handy 250mm x 120mm



CTR001 - Australia 900mm x 600mm



World Maps - Large



Mapco has a few different Mural maps available, these are like wall paper and are glued to a wall or board.

Enquire for more information as to what is available and prices.



WLD014 - World XL Blue 1825mm x 1220mm



WLD015 - World XL Antique 1825mm x 1220mm



World Maps



WLD033 - World Mega Map 2320mm x 1460mm



WLD003 - World Large NZ Centred 1550mm x 990mm



WLD021 - World Large with Flags 1430mm x 990mm



WLD055 - World Political Standard 1000mm x 650mm



WLD016 - Upside Down World 850mm x 600mm



WLD007 - World with Flags Small 1000mm x 700mm

Map Conz LTD

(Exclusive to MAPCO NZ LTD)



WLD002 - Mapco World Political 840mm x 600mm



WLD056 - Mapco World No Names
Approx 760mm x 520mm



WLD013 - Earth at Night 900mm 560mm



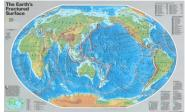
WLD005 - World Peters
Projection 820mm x 590mm



WLD006 - World Kiwi 1000mm x 700mm



SPC004 - Dynamic Earth 920mm x 610mm



WLD010 - Fractured Earth Approx. 840mm x 520mm



WLD004 - World Antique 1170mm x 780mm



WLD050 - World Explorer 810mm x 510mm



WLD027 - New & ACCVRAT World 920mm x 620mm



WLD030 - Mapco World A3 (Min Order 10 @ \$10.00 each



WLD025 - Antique Coloured World 920mm x 620mm



World 17th Centuary 920mm x 620mm



Countries of the World



CTR003 - China 760mm x 600mm



CTR006 - Spain & Portugal 830mm x 560mm GLOSS ONLY



CTR011 - The Balkans 760mm x 600mm



CTR022 - Greece 760mm x 600mm



CTR009A - USA Classic 1100mm x 770mm



CTR009B - USA Executive 1100mm x 770mm



CTR017 - Central America 770mm x 600mm



CTR013 - The Middle East 760mm x 600mm



CTR015A - Europe Classic 760mm x 600 mm



CTR015B - Europe Executive 760mm x 600mm



CTR018 - Russia 770mm x 600mm



CTR023 - Canada 970mm x 810mm



CTR004 - France & The Netherlands 600mm x 770mm



CTR005 - Italy 600mm x 860mm



CTR007 - Germany 600mm x 770mm



CTR008 - South America 600mm x 770mm



CTR010 - Afghanistan & Pakistan 600mm x 770mm



Countries of the World



CTR012 - Britain & Ireland 600mm x 760mm



CTR016 - The Americas 900mm x 600mm



CTR019 - India 600mm x 770mm



CTR020 - Africa 600mm x 770mm



CTR021 - Japan 640mm x 730mm

Other Maps



CTR014 - Shakespeare's Britain 700mm x 500mm



CTR030- Mapco Europe Physical (Exclusive to MAPCO NZ) 800mm x 570mm



CTR029 - Mapco Europe Political (Exclusive to MAPCO NZ) 800mm x 570mm



SPC102 - Europe 920mm x 620mm



SPC003 - Antarctica 790mm x 510mm



Holy Land 800mm x 510mm



Holy Land 800mm x 510mm



Charts & Posters



SPC062 - Educational Basics 610mm x 920mm



SPC057 - Times Tables 610mm x 920mm



SPC012 - Periodic Tables 920mm x 610mm



SPC056 - Tell The Time 610mm x 920mm



SPC009 - Body 2 610mm x 920mm



SPC011 - NZ Fish ID Approx. 590mm x 770mm



SPC078 - Flags of the World 610mm x 920mm



SPC058 - The Ocean 590mm x 840mm



SPC059- Arctic & Antarctic 610mm x 920mm



SPC072 - Volcanoes 590mm x 840mm



SPC060- Dinosaurs 610mm x 920mm

*Limited stock available on some of these products



Charts & Posters



SPC008 - Solar System (B) 920mm x 610mm



SPC010 - Solar System (P) 920mm x 610mm



SPC018 - Solar System with Moons SPC100 - Solar (19) 920mm x 610mm




920mm x 610mm

Music Charts



SPC014 - Guitar Chords 610mm x 920mm



SPC061 - Guitar Black 610mm x 920mm



SPC074 - Guitar Purple 530mm x 820mm



SPC017 - Guitar Riffs 590mm x 840mm



SPC016 - Classic Guitar 610mm x 920mm



*SPC019 - Piano Chords 760mm x 520mm



*SPC015 - Ukulele 420mm x 570mm

*These posters are exclusive to MAPCO NZ LTD

Ma NZ LTD

Globes



GLB061 - Apollo 23cm Globe Plastic Base



GLB034 - Traveller 30cm Globe Plastic Base



GLB014 - Trekker 15cm Plastic Base Min Order 6



GLB027 - Explorer 30cm Globe Metal Base



GLB058 - Pioneer 30cm Metal Base Full Meridian



GLB033 - Quincy 23cm Wooden Base



GLB032 - Forester 23cm Wooden Base



GLB031 - Franklin 30cm Metal Base



GLB011 - Animals Inflatable 50cm Plastic



GLB010 - Animals Inflatable 30cm **Plastic**



GLB050 - Inflatable Political 40cm Plastic



GLB052 - Inflatable Political 30cm Plastic

* More Globes available on request *Limited stock available on some of these Globes please enquire